# TRANSFORM LOCATION DATA INTO BUSINESS INSIGHTS WITH LOCATION INTELLIGENCE & DATA VISUALIZATION



## **WORLDWIDE ACCESS**

PIONEERS IN LOCATION INTELLIGENCE

1,200+ CUSTOMERS, 200,000 END-USERS | \$30M FUNDING TO DATE | 100+ TEAM MEMBERS

Accel

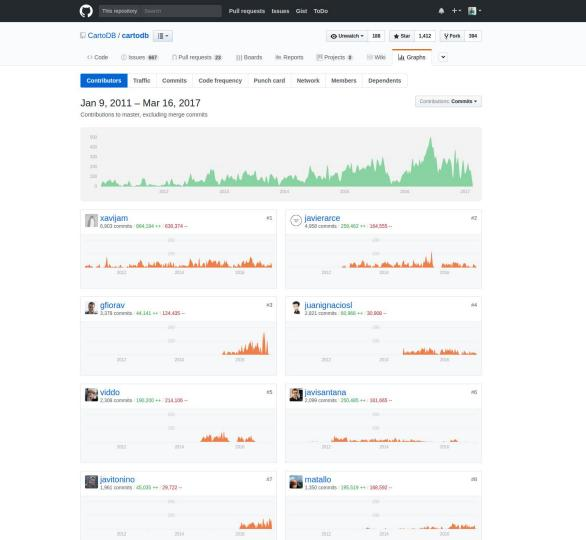
EARLYBIRD



**( i kibo**ventures



# vizzuality.



# DATA IS TRANSFORMING

**ALL ORGANIZATIONS** 

By 2020, approximately 25 billion devices will be permanently connected through the internet, all of which will generate location data.

**SOURCE: GARTNER** 

# LOCATION IS THE NEW CHAMPION OF ANALYTICS

#### LOADS OF LOCATION DATA GENERATED AND NOT PROVIDING INSIGHTS

Huge opportunity to expand Location Intelligence to new organizations that are now getting ready to be location aware. The previous platform generations are not able to capture this new market.



80%

Of all data collected has a location element on it

10%

Of that data actually is used to power business decisions

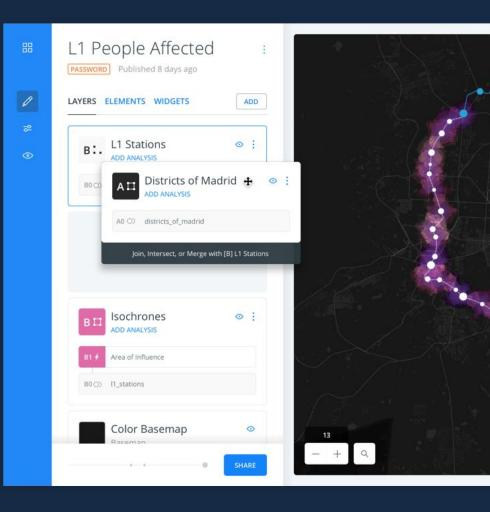
USING CARTO TO VISUALIZE HOW FAR BIRDS FLY IN A SINGLE NIGHT

# PRODUCT OFFERING

### A NEW WAY OF WORKING WITH LOCATION

CARTO Builder helps you ask "where" and "why." Filter, cluster, and explore location-based trends. Test your hunches and gain new perspective by incorporating our public data. Do advanced analysis on the fly, and see the results in real time.

- Instant dashboards to get users exploring
- Fast, creative, dynamic analysis
- Integrated style-by-value and zoom
- Less coding, more insights
- Publish visualizations everywhere and with more control







#### **WIDGETS**

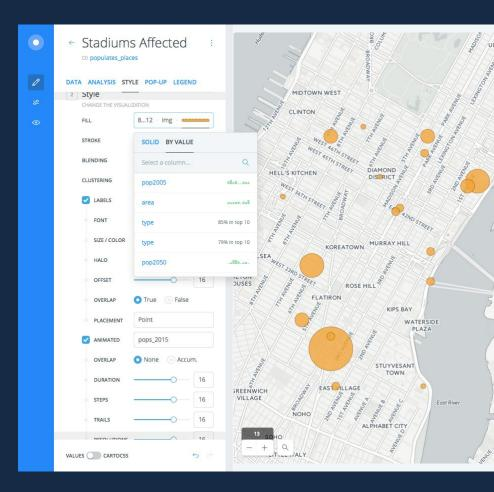
Start building a dashboard right away! No coding required. Widgets carry your data and provide all the levers and switches to play with it.

- Quick-build widgets turn on with a checkbox
- Preview your data within the UI before creating a widget
- Widgets dynamically change the analysis
- Create many maps from one dataset

#### **VISUALIZATION**

Extract insights instantly through our new visual language: aggregation and style-by-value.

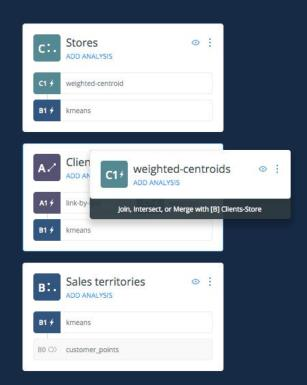
- Reflect your data's value by fill or size, or both
- Sort through point data with aggregation tools – by squares, hex bin, or geography
- Design a style once and apply it to different layers and workflows

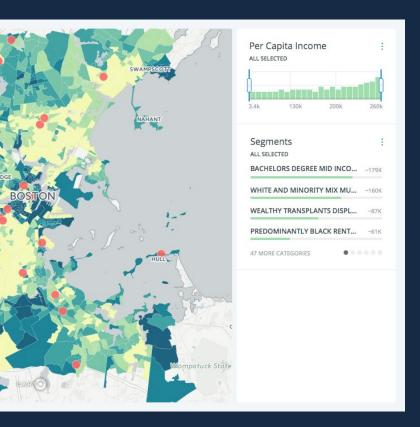


#### **ANALYSIS**

Go from sketching to hard insights in a matter of minutes through flexible, chained workflows – with cached steps along the way.

- From buffers and clusters to advanced analysis functions – without SQL
- Cached analysis results allow the user to iterate quickly – move backwards and forwards without worry
- Interacting with widgets dynamically changes your analysis





#### **PUBLISH**

Release your findings to the right audience – with specific data, view and format in mind.

- Publish changes in your own time stage them before release
- Snapshots, URLs with details about the state of the viz, make it easy to get specific data views to your audience
- Publishing is just as portable as ever, now with our Mobile SDK.

#### **ENGINE**

## THE MASSIVE POWER BEHIND LOCATION INTELLIGENCE

A collection of geospatial tools, services, and APIs for the rapid development of easy-to-use location applications, CARTO Engine empowers your organization with scalable analysis and enrichment solutions you can fully embed in your web & mobile apps.

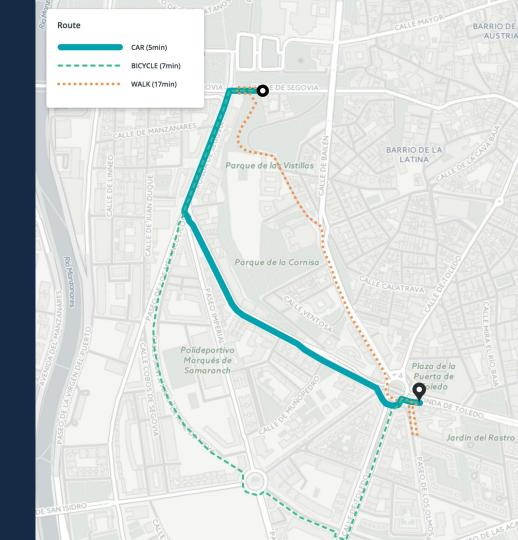
- APIs
- Mobile SDK
- Location Data Services
- Data Observatory
- Data Connectors

HEN. BUILDER **DATA CONNECTORS APIs** ENCINE LOCATION DATA SERVICES MOBILE SDK DATA OBSERVATORY

## LOCATION DATA SERVICES

# EXCEPTIONAL DATA, TECH & CARTOGRAPHY TO POWER YOUR APPS

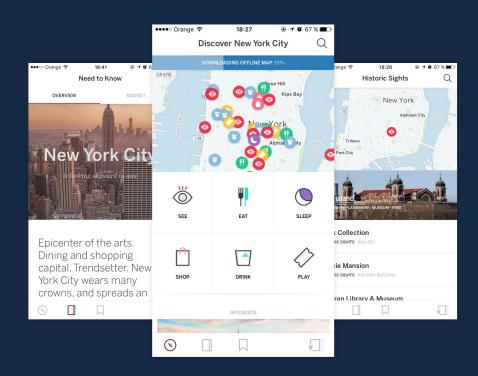
A set of Location Data Services including vector basemaps, geocoding, routing, and demographic data augmentation services to help extract the full potential of location intelligence.



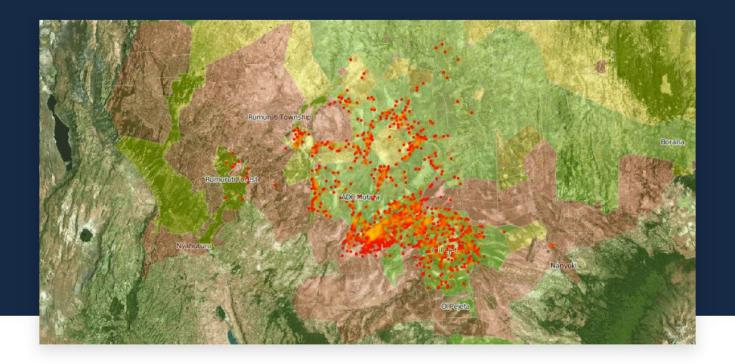
#### **MOBILE SDK**

Custom mobile maps SDK for Android, iOS, WP10 and Xamarin supporting online and offline solutions.

Benefit from the performance and scalability of the CARTO SDK and enable online & offline base maps, online & offline routing, GIS editing, 3D features and indoor mapping for your apps.



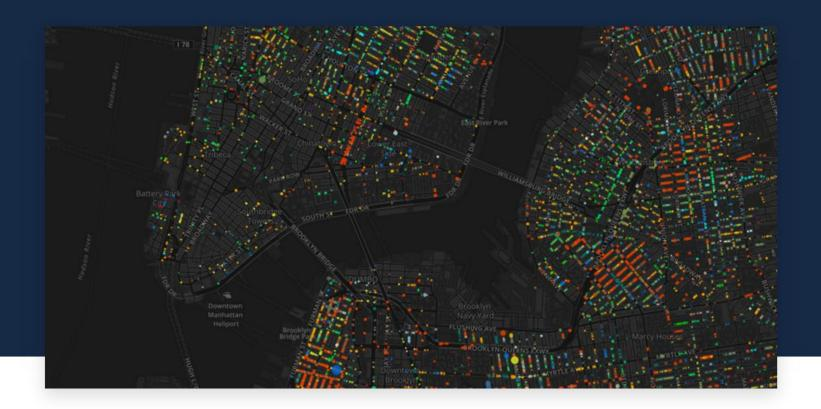




NATURAL RESOURCES

## VISUALIZING NOCTURNAL MOVEMENT OF ELEPHANTS

Space for Giants is an international conservation charity, dedicated to ensuring that the largest mammals have, 'the space and security to live and move freely in the wild forever.' They've been tracking five elephants for over a year, and wanted to



NATURAL RESOURCES

#### STREET TREES OF NEW YORK CITY

New York City's urban forest provides numerous environmental and social



NATURAL RESOURCES

## GLOBAL FOREST WATCH: MONITOR DEFORESTATION IN REAL TIME



#### **TYPES OF PARTNERSHIP**

SI/CONSULTANT/SERVICES **RESELLER/REFERRAL TECHNOLOGY/OEM DATA PROVIDERS** 

#### **PARTNERSHIPS**

80+ partners worldwide covering all geographies with extensive implementation expertise. Ideal profile: Tech integrators, consulting companies, Business Intelligence ecosystem partners.



























































#### **GET IN TOUCH**

**ERNESTO@CARTO.COM** 

ERNESTO MARTINEZ, SUPPORT ENGINEER

RAMIROAZNAR@CARTO.COM

RAMIRO AZNAR, SOLUTIONS ENGINEER



